A panel session Deep enough, wide enough: What makes a river legally navigable?



## Historical roots of navigability

Scene from a Navigable River John Constable 1816

#### Navigable-in-fact = Navigable-in-law

**Bound Down the River** Currier and Ives Lithograph 1870

## Assessing navigability





Mosquito Fork of the Fortymile River, Alaska

#### Adjudicating navigability



Great Falls on Missouri River, Montana ~1910 PPL Montana v. Montana – Supreme Court Case





### Panelists





#### Doug Whittaker



Delta River, Alaska



#### **Doug Whittaker**

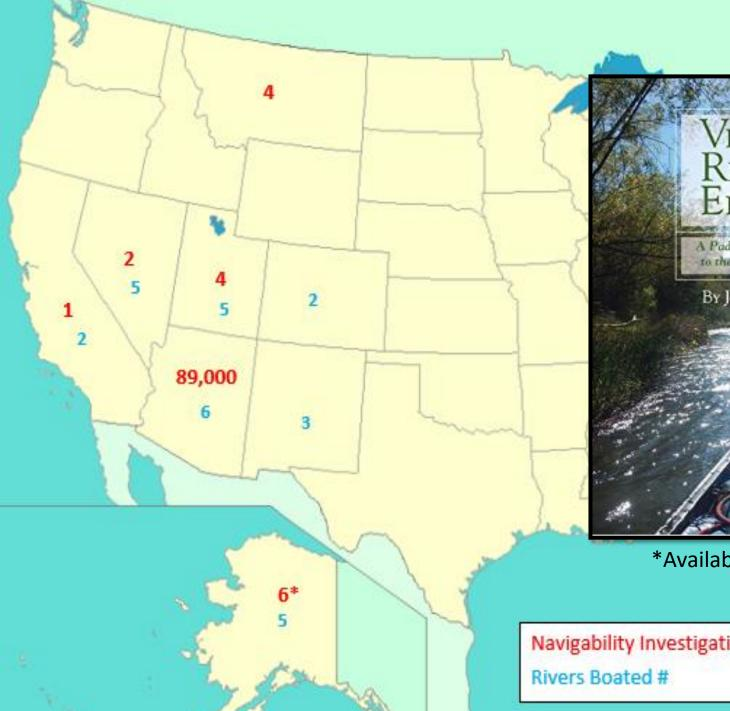



surtauxQ ite

The Narrows, North Umpqua River, Oregon

AZ Cases Since 1992 Statewide Assessments in AZ (89,000 Stream Segments) Statewide Assessments in AK Other Cases in NW & East Coast

Delta River Gorge, Alaska






\*Available on Amazon

Navigability Investigations #

#### Daniel Ball Test: Ordinary & Natural River Condition

- What is "Natural"?
  - Absent Impact of Man
  - Is River Still Natural?
  - When was Natural Condition?
- What is "Ordinary"?
  - Not Flood
  - Not Unusual Drought
- Daniel Ball Test: Highways of Commerce vs. Susceptibility
  - What is Commerce?
  - What Type of Boat Necessary
  - Susceptibility & Difficulty







#### Dugouts, driftboats, drafts, and difficulty

Rivers Fishing



# **Bo Shelby**



The Narrows, North Umpqua River, Oregon

#### On to the panel questions

Delta River, Alaska

#### 1. Ordinary and natural

**Bettles River, Alaska** 

## **Defining ordinary**



John Day River, Oregon

#### **Defining natural**



Dredging on Housatonic River Mine tailings, Tuluksak River, Ak

Pistol Creek log jam, Middle Fork, ID







# How often and for how long?

O'Brien Creek, Fortymile River Basin, Alaska

#### 2. Criterion craft and "meaningfully similar"











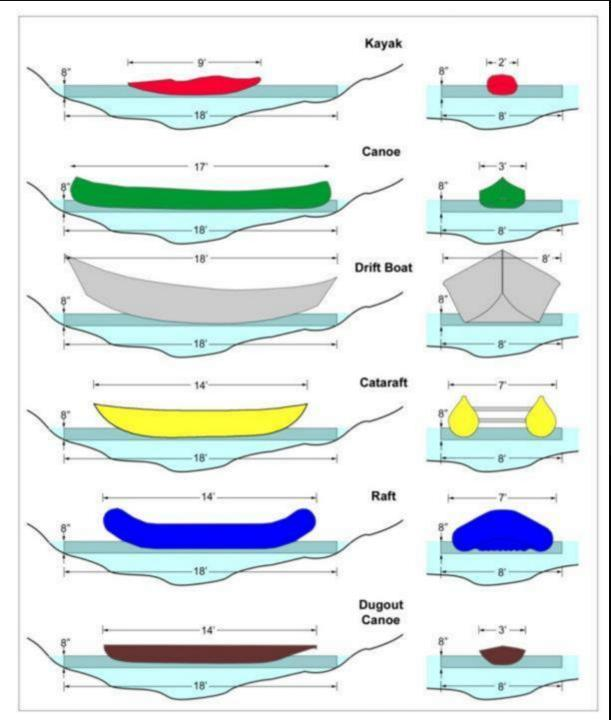













#### Channel dimension needs?







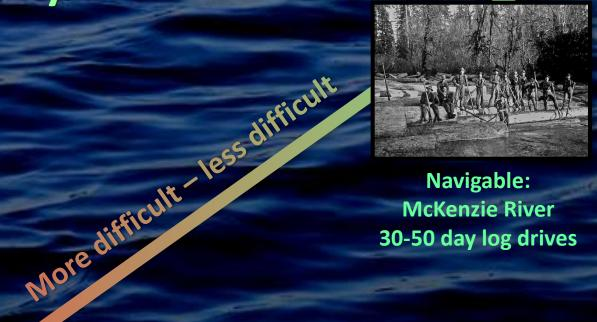
## Durability







#### **3. Difficulty**



Navigable: **McKenzie River** 30-50 day log drives

#### Not navigable: **Missouri River at Great Falls** 17 miles & > 1 day portage

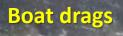




#### "Need not be without difficulty, extensive, or long and continuous"

Oregon v. Riverfront Protection Association (McKenzie, 1982) Argued before 9th Circuit Court of Appeals

#### **Defining difficulty**

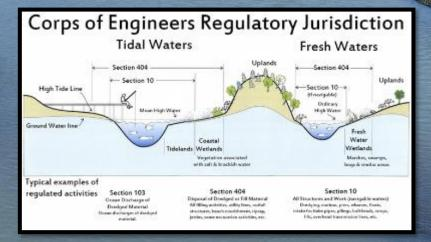








# 4. Boundary determination

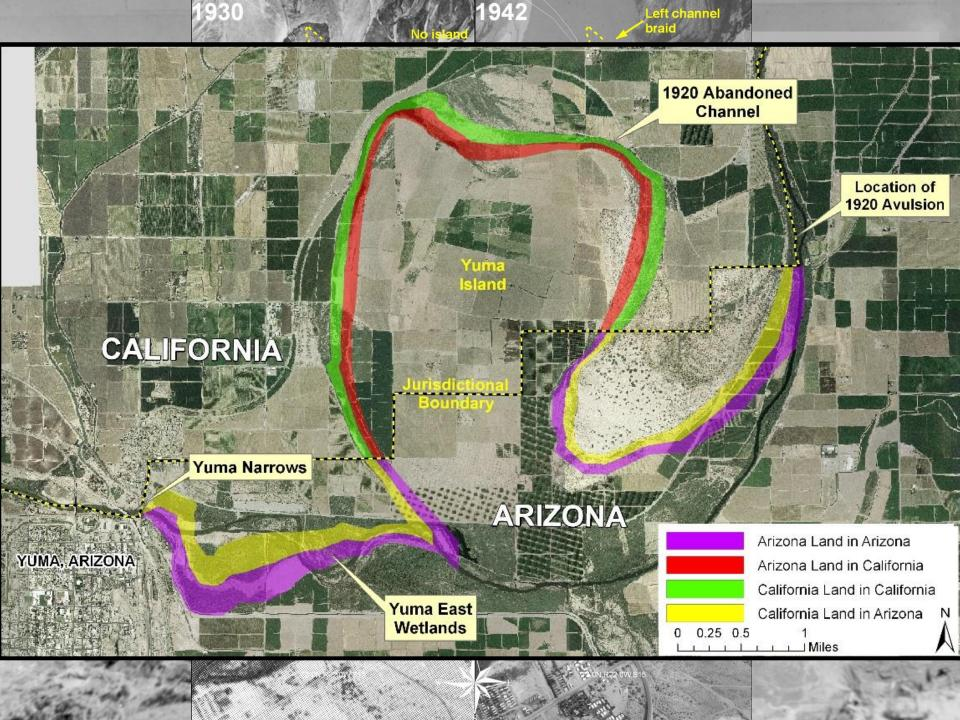


Knik River, Alaska

#### So...your river is officially Navigable. Now what?

Colorado River Channelization, 1965





#### 5. Post-navigability

John Day River, Oregon

## 6. Desktop methods











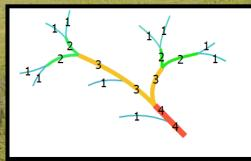


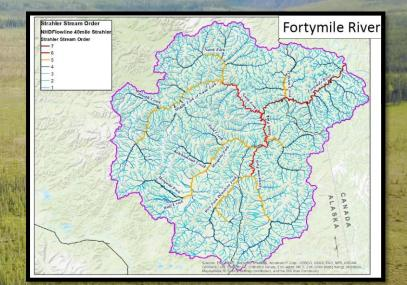


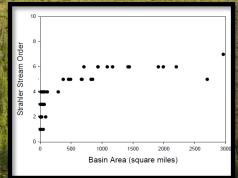




#### Strahler stream order and basin area size







Confluence of the West Fork and Dennison Fork of the Fortymile River, Alaska

#### **Existing use** & published information

2009 Monitoring Report North Unpeper Wild & Scenie Rive

Barrow of Land Monagement, Roseburg Dustriet ever I that be

Lingsqua National Ferry

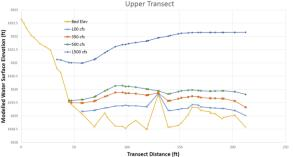




#### Hydraulic geometry measurements & 2-D modeling







#### 7. Fieldwork





Boulder Garden – representative rapid on Mosquito Fork of Fortymile River, AK

## Final thoughts?